COUNTRY REPORT: BHUTAN (Visiting Researcher -FY2019B, January 13 -April 9, 2019)





Nima Tshering District Disaster Management Officer District Administration, Dagana



Disclaimer

This report was compiled by an ADRC visiting researcher (VR) from ADRC member countries.

The views expressed in the report do not necessarily reflect the views of the ADRC. The boundaries and names shown and the designations used on the maps in the report also do not imply official endorsement or acceptance by the ADRC.

Table of Contents

D	isclaim	er		
T	able of	Con	tents	i
Li	st of Fi	igure	s	iv
Li	st of Ta	ables	S	i\
Li	st of A	bbrev	viations	٠١
Li	st of G	lossa	ary of Terms	۰۰۰۰۰۰۰۰۰۰۰۰۰۰۰۰۰۰۰۰۰۰۰۰۰۰۰۰۰۰۰۰۰۰۰۰۰۰
1.	Ger	neral	Information	1
2	Nat	ural l	Hazards in Bhutan	2
	2.1	Nat	ural Hazards Likely to Affect the Country	2
	2.2	Rec	ent Major Disasters	ε
	2.2.	1	Earthquake	ε
	2.2.	2	Windstorm	7
	2.2.	3	Glacial Lake Outburst Floods (GLOF)	S
	2.2.	4	Flash Floods	10
	2.2.	5	Landslides	11
	2.2.	6	Forest Fires	12
	2.2.	7	Structure Fires	13
	2.2.	8	Pest and Disease Outbreaks	13
	2.2.	9	Drought	14
3.	Disa	Disaster Management System in Bhutan		
	3.1	Adn	ninistrative System in Bhutan	14
	3.2	Lega	al System and Framework	14
	3.3	Stru	ucture of Disaster Management	15
	3.3.	1	National Platform for Disaster Risk Reduction	15
	3.3.	2	National Organizations for Disaster Risk Reduction	16
	3.3.	3	Local Organizations for Disaster Risk Reduction	16
4.	Disa	aster	Management Strategy, Policy and Plan	17
5.	Buc	lget S	Size on National Level	18
	5.1	Res	ponse and Relief Expenditure	18
	5.2	Bud	lget for National Disaster Management Activities	18
	5.3		lget for Department of Disaster Management	
	5.4	Rec	overy and Re-construction	19

6.	Pro	gress of the Implementation of Hyogo Framework for Action (HFA)	27
	6.1	Strategic Outcome for Goal 1	
	6.2	Strategic Outcome for Goal 2	28
	6.3	Strategic Outcome for Goal 3	28
7.	Incid	lent Command System in Bhutan1	.7-21
8.	Recer	nt Major Projects on Disaster Risk Reduction	30
9.	Asia	an Disaster Reduction Center Counterpart	32
10	. Ref	erences	32

List of Figures	
Figure 1: Location Map of Bhutan	2
Figure 2: 2009 Earthquake damage	7
Figure 3: 2013 windstorm damage	3
Figure 4 : Glacier Lake Out-Burst Flood (GLOF)	7
Figure 5: Flash Flood	4
Figure 6: Forest Fire	7
Figure 7: Mongar Town Fire	5
Figure 8 : Landslides	8
Figure 9: Artificial dam formation	6
Figure 10: BHU and Rural home roof damage by windstorm	9
Figure 11: GLOF of 1994	12
Figure 12: Throthomi lake site after lake mitigation	11
Figure 15: Outline of Disaster Management Institution in Bhutan	14
Figure 16: National Organization for DRR	16
Figure 17: Local Organization for DRR	17
List of Tables	
Table 1: List of recent earthquakes that have affected Bhutan (DDM, 2014)	
Table 2 : Recent Windstorm Disaster (DDM, 2014)	
Table 3: List of GLOF and Flash flood disaster events (DDM, 2014)	
Table 4: List of Landslide events in Bhutan (DDM, 2014)	
Table 5 : Forest Fire Incidences 2016	
Table 6 : List of Structure fires in Bhutan	
Table 7: Progress in Laws and Framework in Bhutan	
Table 8: Annual Budget of DDM	
Table 9: Source of Funds for NRRP 2011(2009 Earthquake)	
Table 10: Source of fund for the NRRP 2012 (2011 Earthquake)	
Table 11: List of recent major project on DRR in Bhutan	30

List of Abbreviations

ADRC Asian Disaster Reduction Center

BHU Basic Health Unit

CBDRM Community Based Disaster Risk Management DDMC Dzongkhag Disaster Management Committee

DDM Department of Disaster Management
DES Department of Engineering Services

DoC Department of Culture

DGM Department of Geology and Mines

DMSPF Disaster Management Strategic Policy Framework

DRR Disaster Risk Reduction

DSE Department of School Education

ECR Extended Classroom

GNHC Gross National Happiness Commission

GLOF Glacial Lake Outburst Flood IMTF Inter-Ministerial Task Force

MoAF Ministry of Agriculture and Forests

MoE Ministry of Eduction

MoEA Ministry of Economic Affairs

MoH Ministry of Health

MoHCA Ministry of Home and Cultural Affairs
MoWHS Ministry of Works and Human Settlement
NDMA National Disaster Management Authority

NFP Non Formal Education

NIPPP National Influenza Pandemic Preparedness Plan

NKRA National Key Result Areas

NRRP National Recovery and Reconstruction Plan

ORC Outreach Clinic

PHRD Japan Policy and Human Resource Development

RBP Royal Bhutan Police

RNR Renewable Natural Resources

List of Glossary of Terms

Chorten Stupa Dzong Fortress

Dzongdag District Administrator

Dzongkha National Language of Bhutan

Dzongkhag District
Dungkhag Sub-district
Lhakhang Temple
Thromde Municipal

Gewog Administrative Block consisting of a number of sub-blocks

Chiwog Sub-Blocks consists of number of villages under an elected leader in LG.

1. General Information

Formal Name: Kingdom of Bhutan

Capital: Thimphu

Population: 735,553 (PHCB 2017)

National Language: Dzongkha Capital: Thimphu city

Political System: Democratic Constitutional Monarchy

Currency:NgultrumReligion:Buddhism

Districts (Province):20Sub-Districts:15Blocks:205Sub-Blocks (Chiwogs):1044District Municipality:4Sub- Municipality:10

Bhutan is a small land locked country located in the Himalayan region between two densely populated neighbours China to the North and India to the South. Our country has 20 District Administrations and 205 Blocks, mostly covered by forests and has a rich, unique diverse cultural heritages. The altitude ranges from 100m (above sea level) in the South to 7,500m (above sea level) in the North. Our country has fertile land, fragile mountainous ecosystem with suitable climate for Agriculture cultivation though it has rugged terrain. Agriculture is the main source of income for the livelihood of the people. The dominant topographic features are the high Himalayas in the north with snowcapped peaks and alpine pastures, north—south valleys and ranges forming watersheds, deep valleys created by fast-flowing rivers, rugged foothills, and alluvial plains with broad river valleys. The Valleys in western and central Bhutan are wider with straight or concave lower slopes and substantial alluvial deposits. The valleys in eastern Bhutan cut deeper, and have steep convex side slopes, narrow V-shaped valley floors, and negligible alluvium. Southern foothills of the Himalayas with dense deciduous forests and sandy lowland river valleys.

The country is gifted with numerous glaciers fed rivers that are being exploited to generate electricity for the income generation. Bhutan has four seasons (winter, Spring, Summer, Autumn) and the climatic condition varies with hot subtropical climate in the south to cool winters and hot summers in central valleys and severe winters to cool summers in the north.



Figure 1: Location Map of Bhutan

2. Natural Hazards in Bhutan

- I. Earthquakes;
- II. Floods, including flash floods and
- III. Glacial lakes outburst floods (GLOFs);
- IV. Landslides:
- V. Structural and Forest fires.

- VI. Outbreaks of pests and epidemic diseases:
- VII. Droughts (local-level water stress);
- VIII. Wind storms, hailstones, lightning.

2.1 Natural Hazards Likely to Affect the Country

Bhutan is prone to many natural disaster hazards due to its location in the fragile geological conditions, active seismic zone as per the Indian Codes, steep terrains and variable climatic conditions with great elevation difference. These hazards include, earthquake, windstorms, forest fire or structure fire, landslides, flash flood, Glacial Lake Outburst Floods (GLOF), outbreak of pest, epidemic diseases and drought. Bhutan being located in the fragile young Himalayan range, it is susceptible to many climatic change effects around the globe and increase in the frequency and magnitude of above mentioned natural hazards causing the threat to the lives and property.

Even though Bhutan does not have past available climate change data, Bhutan has been experiencing extreme climate events more frequently over the recent years. The GLOF in 1994 and windstorm in 2011, 2013 and 2014 are some of the recent climate change effects to the lives and property in the country. Also, May 2009, Cyclone Aila was one of the worst climatic disasters in Bhutan causing huge damage to livelihood of people in the country.



Figure 2: 2011 Earthquake damage



Figure 3: 2013 windstorm damage



Figure 4 : Glacier Lake Out-Burst Flood (GLOF)



Figure 5: Flash Flood



Figure 6: Forest Fire



Figure 7: Structural Fire



Figure 8: Landslides 2019



Figure 8: Artificial dam formation

Disaster events faced by Bhutan may not appear large-scale in comparison with disasters affecting other countries, but such events coupled with frequent losses to recurring and seasonal hazards has a serious impact on the assets and livelihoods of the people, and effects on the overall development gains made so far by Bhutan.

In the recent years, due to the rapid urbanization and increase in the populations especially in the urban cities, natural hazards are also increasing and causing the threat to the lives and property. Flash flood, landslides, windstorm and forest fire are some of the seasonal natural hazards. Flash flood and landslides mostly occurs during the monsoon season and forest fire occurs mostly during the dry season. The windstorm occurs mostly during the seasonal change.

2.2 Recent Major Disasters

2.2.1 Earthquake

Bhutan experiences many natural disasters in the recent years, one of the most awaking disaster is the 2009 earthquake followed by the 2011 Earthquake. Bhutan has been affected several times by the past earthquakes like 1897 earthquake measuring M 8.7 with the epicenter located in Shillong Plateau, India, which affected many Dzongs (fortress) in Bhutan.

Table 1: List of recent earthquakes that have affected Bhutan (DDM, 2014)

Year	Magnitude (Richter Scale)	Location	Losses/ Remarks
2003	5.5	Gunitsawa, Paro	Few landslides along highways Minor damages in building Paro, Haa and Thimphu reported.
2006	5.8 and 5.5	Epicenter near Dewathang struck successively between 2:04 a.m. and 2:07 a.m. local time.	Around 126 houses suffered minor damages
21, Sept. 2009	6.1	Narang, Mongar	12 live lost, damaged 4950 households, 45 BHUs, 117 schools, over 800 cultural heritage buildings; 29 RNR offices and 26 Gup's office Total estimated loss of Nu. 2501.00 million (US\$ 42.00million)
18 Sept. 2011	6.9	Greater Sikkim Area, mostly affecting Haa, Paro, Samtse and Chukhha Dzongkhags in Bhutan.	Loss of one life due to landslides and 14 injuries. 6977 rural home damaged, 36 schools, 22 hospitals, 286 heritage sites, monasteries, 27 RNR centers.
4 Jan 2016	6.7	Manipur Earthquake	Affected 221 homes partial, 228 Minors, 13 schools, nine temples, two basic health units, a dzong, and a gewog and Renewal Natural Resources office each. About 80 percent of the damages were reported in Trashiyangtse, Trashigang, Mongar and Pemagatshel. Eastern part affected the most.

2.2.2 Windstorm

Windstorms have become more frequent and widespread disasters in recent years in Bhutan. The 2011, 2013, and 2014 windstorms have affected majority of the districts in Bhutan (refer Table 2). Information on past windstorm damages reveal that the roofs of traditional Bhutanese houses are particularly vulnerable to windstorms given the nature of construction practices in traditional Bhutanese buildings.

The recent windstorm disaster affected mostly the rural homes in Bhutan and affecting the livelihood of the people.

Table 2: Recent Windstorm Disaster

	Year	Dzongkhags/Areas affected	Damages
1	April	17 dzongkhags affected	2424 rural homes roof damaged, 77
	2011		Ihakhangs, 4 chortens, 57
			schools/NFE centers, 21 BHU/ORC,
			6 RNR offices, 4 Gups office and 3
			RBP buildings

2	March-	Zhemgang, Wangdue, Punakha, Haa	221 rural homes roof damaged, 10
	April,		Ihakhangs and 4 schools, 1 RNR
	2012		office
3	July	Sarpang	4 homes roof are affected
	2013		
4	Sept.	Zhemgang	22 rural homes roof damaged, 1
	2013		RNR office, 1 ECR affected and less
			100 acres of maize field are affected
5	Dec	Bumthang, Chukhha, Dagana, Gasa, Haa,	1012 rural homes roof damaged, 12
	2013	Lhuentse, Paro, Punakha, Samtse,	schools /ECRS, 58 cultural heritage
		Trashigang, T/Yangtse, Thimphu,	sites, 3 local govt. offices and 8
		Wangdue	BHUs/ORCs affected
6	March	Dagana, Mongar, S/Jongkhar, Sarpang,	102 rural homes roof damaged, 2
	2014	Trashigang, Zhemgang	schools and 4 lhakhangs affected
7	May	Samtse Dzongkhag	106 homes, 20 government
	2014		structures are affected
8	April	Dagana,Tsirang,Chukha, Sarpang,	972 Structures, 5 cattle, crops
	2015	Samtse,Phuntsholing,Pema Gatshel and	damaged, 3 persons injured.
		Samdrup Jongkhar	Community temples and govt structures damaged.
9	25 Feb	Punakha	37 Houses and several govt
	2016	Tanakia	government structures are affected
10	10	Paro	18 rural homes damaged
	February		-
	2018		
11	31 March	Samdrupjongkhar,Pemagatshel,Tashigang	125 Residential and Public
	2019	and Mongar	structures damaged





Figure 9: Schools, BHUs and Rural homes roof damaged by windstorm

2.2.3 Glacial Lake Outburst Floods (GLOF)

The most recent GLOF disaster event is 1994 GLOF, triggered by the outburst of Luggye Tsho in Lunana caused massive damages downstream in the Punakha-Wangdue valleys and claimed 21 lives. A study conducted by the Department of Geology and Mines (DGM) in collaboration with ICIMOD identified 2,674 glacial lakes in Bhutan alone, of which 562 are associated with glaciers.



LemthangTsho (before GLOF) May 2015



LemthangTsho (After GLOF) June 2015

2.2.4 Flash Floods

One of the most recent climate change effect disaster is 2009 Cyclone Aila precipitated floods, which affected the whole of Bhutan taking 12 lives and causing losses of more than Nu. 700 million. Most of the flash flood occurs during the monsoon season (refer table 3).

Table 3: List of GLOF and Flash flood disaster events (DDM, 2014)

	Year	Origin	Affected Areas	Impact
1	1994	Eastern Lunana	Punakha-	21 lives lost, 91 households affected, 12
		(burst of Lugye	Wangdue valley	houses damaged, 5 water mills washed
		Tsho)		away, 816 acres of dry land.
				965 acres affected by sand and silt, damage
				to livestock and stored grains and materials,
				4 bridges washed away, 2 chortens
				destroyed, 1 temple in Tsojug badly
				damaged.
2	2000	Heavy rains	Phuentsholing,	49 lives lost, Damages to factory
		(Flood)	Pasakha and other	infrastructure in Pasakha,
			southern cities	
3	2004	Heavy rainfall	Six eastern	9 lives lost, 29 houses completely washed
		(Flood)	dzongkhags,	away, 26 houses collapsed and 107 houses
			Trashigang,	partially damaged; 161 acres of wetland and
			Trashiyangtse and	503 acres of dry land washed away; 39
			Samdrupjonkhar	irrigation channels damaged
			being the most	
			affected ones.	
4	May	Cyclone Aila	17 districts were	12 live lost, estimated damages losses of
	2009	brought	affected.	Nu. 719 million
		unprecedented		

		rainfall and flooding to the country.		
5	June 4	Flash flood	5 villages in	Over 14 acres of agricultural land filled with
	2013	caused by	Kabisa gewog,	debris
		Jichuronchu	Punakha affected	
		(tributary of Mo		
		Chu) due to		
		heavy rainfall.		
6	August	caused by	125 family	Southern Bhutan affected most drained
	2016	Heavy	displaced 4 people	huge national budget for reconstruction
		Monsoon	lost lives	and restoration.
7	August	Flash flood	4 Non –Nationals	Millions of PHPA-II, properties damaged.
	6,2019	caused by	lost lives and	
		swollen	millions worth	
		Phangruchhu,	properties	
		Jarogang	Damaged	



Lugge Tsho, and Thorthormi Tsho. Also showing is the trench formed by water flowing from Lugge Flanging Glacier into Thorthormi Lake. The breach point of Lugge (Phontso Norbu October 1994)

Figure11:Thorthomi



Figure 12: GLOF of 1994

2.2.5 Landslides

In the rugged mountain environment of Bhutan, landslides form an ever-present natural hazard. Landslide events (refer table 4) are closely linked with seasonal rain, earthquake, and flooding events.

Table 4: List of Landslide events in Bhutan (DDM, 2014)

Year	Causes	Affected Areas	Impact/Damages
2000	Seasonal Thimphu, Chukha,		Phuentsholing – Thimphu highway severely
	Monsoon	Trashigang,	disrupted by numerous major landslides
		Samdrupjongkhar,	(Sorchen, Jumja, Chhukha);
		Mongar, Lhuentse,	Highways and roads between and within
		Pemagatshel,	districts are blocked due to landslides
		Samtse, Tsirang,	Most of the feeder roads were reported as
		Sarpang, Zhemgang,	blocked
		Wangduephodrang	
21 Aug	Sudden burst	Thimphu-Tsirang	Loss of 2 pre-primary school children when the
2002	of sliding mud	highway	vehicle they were travelling in to school was
	and debris		buried in a sudden landslide in Tsirang.
25 April	Triggered by	Palamphu, Mongar-	2 buried alive, 1 injured
2005	heavy rain	Lhuentse highway	
		(mudslide)	
2 July	n/a	Bemsisi,	A total of 7,150.9 square meters of wetland
2006		Thimphu(landslide)	affected by the landslide.
18 Sept	September	Haa	Loss of one life due to landslides triggered by
2011	2011 Sikkim		the earthquake.
	earthquake		

2.2.6 Forest Fires

Bhutan is rich in forest coverage and around 72.5 per cent of the land is covered by forest but Bhutan is also prone to frequent forest fires. Most of the forest fire occurs during the dry season between November and April. The recent list of forest fires around the country refer table 5.

Table 5: Fire Incidences in Bhutan 2016

SI. No	Dzongkhag	No of cases	Area (Acres)	Forest type
1	Bumthang	1	4	Blue pine
2	Chukha	1	1.5	Mixed Conifer
3	Haa	3	86	Blue pine & Mixed conifer
6	Lhuentse	6	1169	Chir Pine
12	Mongar	6	3804.6	Chir Pine,Blue pine & Oak Forest
18	Paro	5	1069.56	Blue pine
23	Punakha	7	911.1	Plantation & Chir Pine
30	Samdrupjongkhar	1	45	Bamboo and broadleaved
31	Sarpang	1	11	Broadleaved
32	Thimphu	21	1902.6	Blue pine,Mixed conifer Grassland,Others
53	Trashigang	3	1644.2	Chir pine
56	Tsirang	3	58.00	Mixed Broad leaf

59	Wangdue	11	9750.94	Chir pine
70	Zhemgang	3	600	Broadleaved & Chir pine
		72	21057.5	Total area Burnt

2.2.7 Structure Fires

The June 2012, Wandguephodrang Dzong (fortress) fire is the most recent and devastating fire disaster in the recent history of Bhutan; we lost the very important historical monument in our country. Also, the three consecutive fires in Chamkhar town in Bumthang caused huge loss to property. In 2016 there are two major fires such as Mongar town fire and Chamkhar town fire which divested huge property loss and drained government revenue. In August, FCB fire in Samdrup Jongkhar incurred 30 Million Ngultrum and Mega store for eastern Bhutan is burned into ashes.

Table 6: List of structure fires in Bhutan

	Year	Causes	Affected areas	Impact
1	19 April	Electrical short-	Taktsang Monastery,	Main structure of the monastery
	1998	circuit/ butter lamps	Paro	was damaged severely in the fire.
2	2002	-	Yangthang village,	25 rural houses burnt down.
			Haa	
4	Oct 2010	-	Wamrong village,	14 houses destroyed.
			Trashigang	
5	26 Oct	Electrical short-	Chamkhar town,	2 live lost and 55 structures
	2010	circuit	Bumthang	destroyed affecting 64 families.
6	18 Feb	-	Chamkhar town,	18 houses burnt down, affecting 36
	2011		Bumthang	families (107 individuals)
7	27 May	-	Chamkhar town,	30 houses completely burnt down,
	2011		Bumthang	3 houses partially damaged,
				affecting 56 families
8	24 June	Electrical short-	Wangduephodrang	Complete loss of the historic
	2012	circuit	Dzong, Wangdue	fortress, along with many artifacts;
9	15 Feb 2015	Candle as per news	Sarpang bazaar	More than 50 shops are completely burnt down
10	16	Gas stove human	Mongar Town	More than 10 Shops and More 30
	August 2016	error		Families lost properties
11	8 August	Electric Short-circuit	Food Supply Mega	Worth more than 100 Million
	2017		Store S/Jongkhar	damaged
12	16	Electric Short circuit	Labour Camp	10 Labourers affected
	January,		Razed to ground at	
	2020		Lingzhi Dungkhag	

2.2.8 Pest and Disease Outbreaks

Bhutan people are susceptible to outbreaks of many diseases such as bird flu and H1N1 influenza and pest outbreaks such as Army Worms and Giant African Land Snails due to climatic conditions of Bhutan. Even though Bhutan do not experienced the severe outbreak of any diseases but Government

has established a national preparedness mechanism to prevent the possible outbreak of diseases or pest.

2.2.9 Drought

Even though Bhutan is located in the high Himalayan with lot of water resources but being located on the steep terrain, it is difficult for the framers to get access to the perennial rivers. Therefore, they depend on the monsoon season for their paddy plantation. Most of the Bhutanese farmer depends on subsistence farming. Therefore, timely precipitation is very important for the Bhutan farmer. However, due to the extreme variations in climate and weather patterns as per the National Adaptation Programme of Action (NAPA), Bhutan also suffers from the drought. Government has implemented Climate Change and Adaptation Programs into developments in 2015. Drawn strategic plan 2015 to 2020 for five years.

3. Disaster Management System in Bhutan

3.1 Administrative System in Bhutan

As per the DM Act 2013 Clause 7 states the establishment of the National Disaster Management Authority (NDMA), as the highest decision making body on disaster management in Bhutan and Department of Disaster Management, as the secretariat to the NDMA. Therefore, the Disaster Management Institutions are formed and some will be formed soon at varies level as per the outline below:

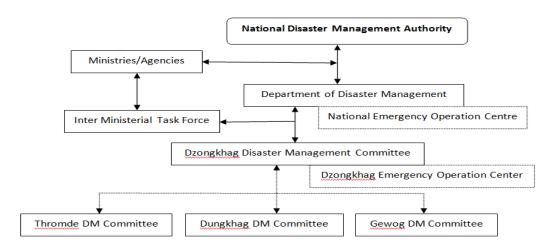


Figure 10: Outline of Disaster Management Institution in Bhutan

3.2 Legal System and Framework

Disaster management being very new discipline to the people of Bhutan and people of Bhutan could not think of framing the laws or guidelines for the disaster management until the 2006. Even though, Bhutan has experienced few major natural disasters in the past as per the record. The first framework of National Disaster Risk Management Framework (NDRMF) was drafted and adopted in 2006.

The 2009 Earthquake in the Eastern part of Bhutan was 1st Epoch making turning point for the Bhutan for framing the laws for the disaster management and the process of drafting of first Disaster Management Act started. Followed by the 2011 Sikkim Earthquake became like 2nd Epoch making turning point for the law maker to speed up in the drafting and approval of the DM act. Therefore, on

27th February, 2013 during its 10 session of Parliament, the first Disaster Management Act of Bhutan was enacted.

Table 7: Progress in Laws and Framework in Bhutan

	Major Disaster Events	Legal System and Framework in Bhutan						
1994	Glacial Lake Outburst Flood (GLOF)							
		4	National Disaster Risk Management					
		2006	Framework (NDRMF)					
2009	Narang Earthquake, Eastern Bhutan	2007	In the process of Drafting DM Act started					
	(M6.1)							
		2009	Given the importance of DM Act					
2011	Sikkim Earthquake (M6.9)							
		2013	DM Act 2013 Enacted					
			Disaster Management Strategic Policy					
		2014	Framework (DMSPF).					

3.3 Structure of Disaster Management

3.3.1 National Platform for Disaster Risk Reduction

At the national level for the platform for DRR, we have National Disaster Management Authority (NDMA) as a highest decision making body on disaster management in the country. The members comprise of:

- 1. The Prime Minister, as the ex-officio Chairperson;
- 2. The Minister for Home and Cultural Affairs, ex-officio Vice Chairperson;
- 3. The Finance Minister:
- 4. The Secretaries of all Ministries;
- Gyalpoi Zimpon;
- 6. Head of the National Environment Commission;
- 7. President, Bhutan Chamber of Commerce and Industry;
- 8. Head, Department of Disaster Management as Member Secretary; and
- 9. Such other member as may be co-opted in accordance with rules framed under the Act.

As per the DM Act 2013, NDMA is responsible for approving - national DM strategies, policies; the national DM and Contingency Plan; national vulnerability and hazard zonation maps; structural and non-structural measures, standards, guidelines and procedures. The NDMA is also responsible for allocation of DM related resources; directing agencies to mainstream disaster risk reduction into their development plans, policies, programmes and projects; and ensuring the establishment of an Inter-Ministerial Task Force.

In addition, the NDMA has the power to direct any agency including private sector on disaster management; on the establishment, develop and provide training in the field of disaster management.

3.3.2 National Organizations for Disaster Risk Reduction

The Department of Disaster Management (DDM) under the Ministry of Home and Cultural Affairs serve as the Secretariat and executive arm of the NDMA as per clause 59 of the DM Act 2013. The DDM is nodal National Coordinating Agency for disaster management in the country and the DDM is responsible for laying down strategies, policies for disaster management; ensuring that agencies mainstream DRR; preparing the National Plan in coordination with relevant Agencies; formulating standards, guidelines and procedures for disaster management; developing and implementing public education, awareness and capacity building programme; developing standard training module and curriculum on disaster management; developing and maintaining Disaster Management Information System; and ensuring implementation of Disaster Management and Contingency Plans.

As per the DM Act 2013, the Inter-Ministerial Task Force (IMTF) is constituted. The IMTF comprises of technical experts from relevant agencies and will consist of such number of members as prescribed by the NDMA. The Head of the DDM is the ex-officio chairperson of the IMTF. The IMTF is responsible for review of hazard zonation and vulnerability maps; structural and non-structural measures; risk reduction activities; national standards, guidelines and operating procedures. The IMTF will also provide technical assistance in the preparation of the National DM and contingency plan and advice the setup of critical disaster management facilities.

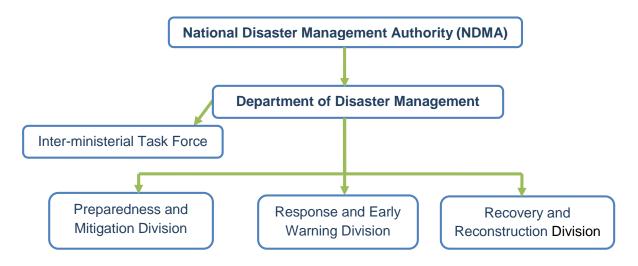


Figure 11: National Organization for DRR

3.3.3 Local Organizations for Disaster Risk Reduction

At the local level, as per the DM Act 2013 mandates every Dzongkhag Administration to constitute a Dzongkhag Disaster Management Committee (DDMC) under the Chairmanship of the Dzongdag. Most of the Dzongkhags has formed the DDMC as per the instruction of NDMA. As the DM Act 2013, the DDMC members comprise of as follows:

1. The Dzongda, as Chairperson;

- 2. A Dzongkhag Welfare Officer from the Druk Gyalpo's Office of People's Welfare, if any;
- Chairperson of Dzongkhag Tshogdu;
- 4. All Gups;
- 5. All Thrompons/ Thromde Thuemi;
- 6. Superintendent of Police of Officer-In-Charge, Royal Bhutan Police;
- 7. Drungchen, Zhung Dratshang or Dzongkhag Rabdey;
- 8. Dzongkhag Disaster Management Officer as Member Secretary; and
- 9. Such other member as may be co-opted in accordance with the DM Act 2013.

The lowest level of the DRR organization committees: Thromde committee, Dungkhag committee and Gewog committee. Based on the requirement in their Dzongkhag, the Chairperson has right to constitute within his/her administration boundary.

The main function of the DDMC as per the DM Act 2013 are: preparing and implementing the *Dzongkhag* Disaster Management and Contingency Plan; monitoring and evaluating measures for prevention, mitigation, preparedness, response and capacity building taken up by sectors in the *Dzongkhag*; ensuring establishment and functioning of Critical Disaster Management Facility; ensuring mainstreaming of disaster risk reduction into the local development plan and programs; ensuring compliance of approved hazard zonation and vulnerability maps; ensuring the enforcement of structural and non-structural measures; ensuring communication of hazard/disaster events to the DDM and NDMA; ensure assessments and monitoring reports; ensure promotion of education, awareness, capacity building at dzongkhag and community level; conduct regular mock drills; report on the progress of implementation of the Disaster Management and Contingency Plan; direct *Dungkhag*, *Thromde* and *Gewog* Disaster Management subcommittees, if any; and perform such other functions as prescribed under the Act by the NDMA.



Figure 12: Local Organization for DRR

4. Disaster Management Strategy, Policy and Plan

In 2006, the Department of Disaster Management with collaboration with relevant agencies formulated the National Disaster Risk Management Framework (NDRMF), which was the first guiding principle for the policy and planning disaster activities in our country. However, due to the increase of populations and urbanization, Bhutan also faced many natural disasters in the recent years. The 2009 and 2011 Earthquakes were the epoch making turning point which lead to the fast enactment of the Disaster Management Act of Bhutan 2013.

As per the DM Act 2013, the Department of Disaster Management formulated the following Policy and Plans in collaboration with relevant agencies:

- 1) Disaster Financing Guidelines 2017
- 2) Disaster Response and Coordination Process at the National and Dzongkhag level
- 3) Disaster Risk Management Strategy 2017
- 4) Disaster Management Strategic Policy Framework (DMSPF) 2014
- 5) Disaster Management Rules and Regulations
- 6) Disaster Management Planning and Contingency Guidelines
- 7) School Disaster Management Planning Guideline
- 8) Guideline on Proper Construction Practices for Non-Engineering Buildings (Stone Masonry)
- 9) National Action Plans for School Earthquake Safety
- 10) National Action Plans for Earthquake Safety of Health Facilities
- 11) Post-Earthquake Safety Assessment Guidance Document
- 12) National Recovery and Reconstruction Plan for 2009 & 2011 Earthquake
- 13) Dzongkhag Disaster Management Plan
- 14) Thromde Disaster Management Plan

5. Budget Size on National Level

Financial Arrangement provision as per the DM Act 2013, there are four different financial arrangement mechanisms; Response and Relief Expenditure, Budget for National Disaster Management Activities, Budget for Department of Disaster Management, Recovery and Re-construction.

5.1 Response and Relief Expenditure

As an emergency measure to meet the expenses for response and relief operation in the Dzongkhag, the DDMC can use the fund from the annual budget of the Dzongkhag in accordance with the guideline formulated jointly by the National Disaster Management Authority and the Ministry of Finance. Later, the NDMA recommend the Ministry of Finance to authorize the use of public funds to defray expenditure incurred for response and relief operation in accordance with the Public Finance Act of Bhutan. Till Department of Disaster Management is working on the ceiling of fund, how much DDMC can use during the response and relief operations.

5.2 Budget for National Disaster Management Activities

This Budget is mainly for the immediate restoration of essential public infrastructure and service centres during or after the disaster. As per the DM Act 2013, there should be a separate budget head to be called the budget for National Disaster Management Activities and should receive adequate budgetary allocation. This budget should be managed and operated by the Department of Disaster Management Secretariat of National Disaster Management Authority.

5.3 Budget for Department of Disaster Management

This budget is a separate budget head for the Department of Disaster Management budget to run the offices and to carry out the following activities:

- a) Capacity building;
- b) Establishing and maintaining Critical Disaster Management Facility including purchase of equipment;
- c) Any other activity as may be required to strengthen the preparedness of the nation against disaster.

Table 8: Annual Budget of DDM from 2012-2018

Fiscal Year	Total Amount (Million)	Remarks
2012-2013	34.157	USD 0.57 million
2013-2014	20.56	USD 0.34 million
2014-2015	35.372	USD 0.59 million
2016-2017	50	USD 0.77 million
2017-2018	98	1.51 million
2018-2019	87.500	-
2019-2020	225.000	-

5.4 Recovery and Re-construction

This budget is mainly for the recovery and reconstruction aftermath of disaster. After the disaster the Dzongkhag Disaster Management Committee should submit the assessment of public assets and infrastructure within its area of responsibility at the earliest with cost estimate along the with the work programme to the Department of Disaster Management for review and submission to National Disaster Management Authority for the approval. Then, the NDMA make recommendation to the Government for release of fund to the sectors concerned for the recovery and reconstruction.

The implementation of the National Recovery and Reconstruction Plan (NRRP) for the 2009 Earthquake was mostly funded through the UN agencies, donors' agencies, support and contributions from the friendly countries. The government also carried out the re-appropriations of Nu. 150.320 million within the 10th FYP budget outlay. The total estimated budget requirement for the implementation of NRRP for the 2009 earthquake was Nu. 699.117 million (USD 11.65 million) and rest being funded through contributions received in the aftermath of the disaster as shown in table 9.

Table 9: Source of Funds for NRRP 2011(2009 Earthquake)

Source of Funds	Cash	Indicative	FIC	Education	Health	Culture	Police	Agriculture	Local Governance
Government of India	250,000,000.00		2,560	33,871,854.64	31,026,000.00	93,254,519.88	51,628,879.73		27,388,799.00
Associazione Amici Del Bhutan	13,000.00		2,527						
Government of the State of Kuwait	80,949,000.00		2,528	30,165,668.08		36,990,688.65	13,589,976.98		
Government of Thailand	522,000.00		2,529						
Government of Singapore	1,411,000.00		2,533			1,400,000.00			
WHO	89,000.00								
Sponsors of Buddha Dordenma Project	10,099,000.00		2,540			10,050,000.00			
UNICEF	827,000.00		2,215						
Government of France	694,000.00								
UNESCO		1,150,000.00				1,150,000.00			
Prince Claus Fund		4,200,000.00	2,570			4,100,000.00			
Liasion Office of Denmark	27,435,328.00		2,576	27,064,499.72					
Bhutan Foundation	536,000.00		2,570			536,000.00			
Global Facility for Disaster Recovery and Re-construction (GFDRR)		23,000,000.00			23,000,000.00				
Korean Organization		586,000.00							
Reappropriation from 10th FYP				99,496,715.88	10,729,000.00			40,095,000.00	
Activities funded through the BRRP with support from UNDP/CIDA			2,566	8,614,319.69	3,264,000.00				
Activities funded through the ADB Project				87,007,683.41					
Unfunded Activities						29,000,000.00			
Australian support through UNICEF				13,269,784.56					
Government contribution to ADB supported projects				22,423,500.00					
TOTAL				321,914,025.98	68,019,000.00	176,481,208.53	65,218,856.71	40,095,000.00	27,388,799.00

The total requirement for the implementation of the National Recovery and Reconstruction Plan (NRRP-2012) is Nu. 1478.43 million which includes Nu. 67.60 million for early recovery and Nu. 82.00 million for DRR components as presented in the table 10:. This is being met through re-appropriation of Nu. 515.06 million from the 10th FYP budget and the rest Nu. 963.37 million needs to be funded by the RGoB and through the contributions received in the aftermath of the disaster to assist in recovery and reconstruction.

Unfortunately, we didn't get good contributions from the international agencies for the implementation of NRRP 2012.

Table 10: Source of fund for the NRRP 2012 (2011 Earthquake)

Source of Fund/Donor	Cash							Gup's Offices /
	Nu in Million	USD in million	In Kind	Education	Health	Culture	RNR	Other Public Infrastructures
UNDP -CERF	34,884,900.00	700,500.00						
UN OCHA	2,264,954.70	49,999.00					35	
UNFPA			2,050 Dignity Kits					
UNICEF			100 School-in-a tent					
			20,879 CGI Sheets					
			5,000 Family Emergency Kits					4,818,000.00
DANIDA	9,159,774.00			9,159,774.00			0	
Re-appropriation from within 10th FYP Budget				28,350,926.00	14,950,000.00	8,097,000.00	16,336,000.00	4,818,000.00
TOTAL	46,309,628.70	750,499.00		37,510,700.00	14,950,000.00	8,097,000.00	16,336,000.00	4,818,000.00

6. Implementation of ICS in Bhutan and Disaster Management Information System

Bhutan is vulnerable to various natural disasters such as floods, earthquakes, landslides, forest fires, etc., hence the need for an effective strategy to lessen the impact of a disaster. Since disasters will continue to strike unabated with and without warning, the Nation as a whole, and the Government in particular, has to plan and prepare to respond to them effectively. The management and mitigation of the adverse consequences of these disasters will require coordinated, prompt, and effective response systems at the National as well as Dzongkhag levels. While many of the components of response activities are the same for different types of disasters, systems need to be developed considering the multi-hazard scenario for optimally utilizing available resources.

The Disaster Response and Coordination Process (DRCP) would be an essential part of this strategy and an ingredient of governance. The DRCP focuses on providing clarity about offsite coordination at the National EOC level and the constitution of an onsite response organization based on the Incident Command System. The DRCP will assist and equip various responding agencies at the National and Dzongkhag levels in organizing, responding to, and coordinating disaster responses. Much of this document is focused on multi-agency coordination and organization of onsite response teams using the DRCP.

The Disaster Response and Coordination Process (DRCP) establishes administrative structures for systematic, coordinated, and effective (NEOC) operations involving multiple national agencies and a well-organized multi-sectoral Incident Management Team. Incident Command System (ICS) principles are utilized throughout the DRCP in order to support the organization of onsite response activities through pre-established response-related functional roles, ensuring there is flexibility in adapting to responder expertise and/or sectoral jurisdiction. Implementation of the DRCP allows for greater efficiencies and more dynamic response options from the initial on-scene responders, as well as it provides for a smoother transition when additional personnel arrive from other agencies. Furthermore, drawing on principles of ICS, the National Emergency Operations Center (NEOC) transitions into the "National Disaster Response Coordination Committee" (NDRCC) during a Type III disaster to support the onsite IMTs at the dzongkhag levels.

Much of the onsite response organization has been designed based on some principles of ICS, hence a brief background about ICS is provided. ICS is a temporary onsite management hierarchy with standardized procedures for managing incidents/disasters of any size without being hindered by jurisdictional boundaries. It is designed to enable effective and efficient incident/disaster response by integrating a combination of facilities, equipment, personnel, procedures, and communications within a common organizational structure. It is used to organize response operations for a broad spectrum of emergencies, from small to complex incidents/ disasters, both natural and manmade, as well as planned events. It is suitable for the civil administration for all types of incident/disaster response and can be used by all levels of government - National, Dzongkhag, Thromde, Dungkhag, and Gewogs, as well as private-sector and non-governmental organizations. It is normally structured to facilitate activities in

five major functional areas: command, operations, planning, logistics, and finance and administration. In addition, the organization can contract or expand based on the needs of the incident/ disaster. The ICS is implemented from August 2017 after one year implemented on trial basis. The concept and idea is borrowed from US Forest Service. The Department of Disaster Management (DDM) has worked in close partnership with the Office for U.S. Foreign Assistance (OFDA) / USAID and United States Forest Service (USFS) since 2011 on implanting its own version of ICS. In partnership with the USFS (International Programs), DDM successfully conducted various training courses at the Dzongkhag and National level which included: Basic and Intermediate ICS, Integrated Planning, and All Hazards Incident Management Team trainings. There are five levels of ICS in Bhutan:

- 1. National Level
- 2. District Level
- 3. Municipal Level
- 4. Sub-District Level
- 5. Block Level

The Department of Disaster Management with the financial support from the World Bank developed Disaster Management Information System(DMIS) for keeping record of disaster data and for efficient response. It comprises of five modules 1. Pre-crisis data 2. Disaster Assessment 3. Report Generation 4. Risk mapping and 5. DRR Activities/Project. This is also part of the DRR response mechanism developed for the immediate support during the disaster. This was developed in 2018 and now the Districts Disaster Management officers all over the 20 District updating the data to the system.

Fig 16: ICS Concept Diagram

Following diagram represents the classic ICS organization:

INCIDENT COMMAND SYSTEM Organization Chart

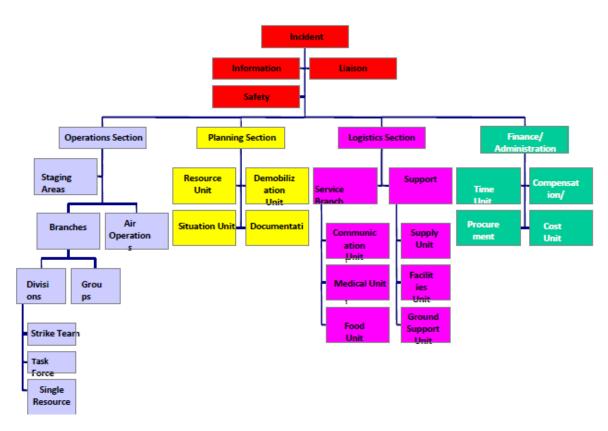


Figure 17. National Level ICS

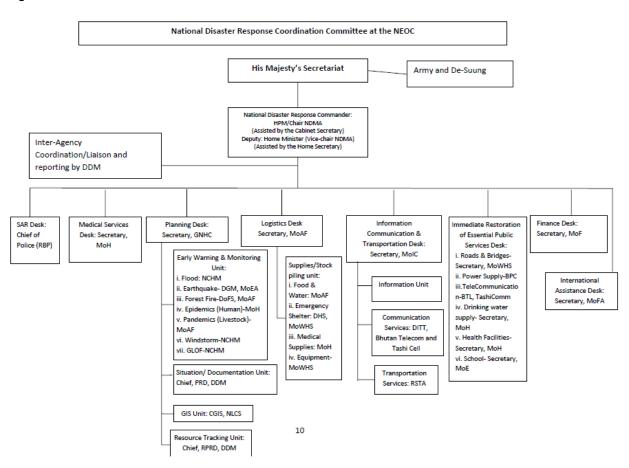


Fig. 18 ICS District Level

Onsite Incident Response Management Team at Dzongkhag Level

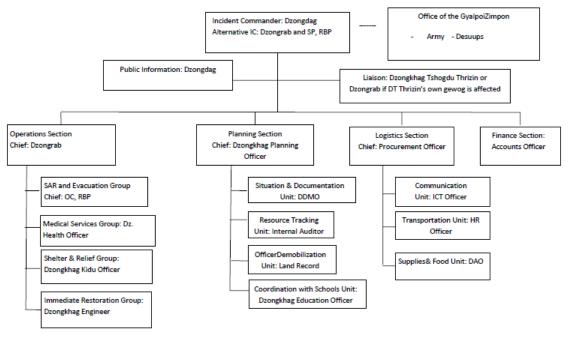


Fig. 19 ICS Sub-District Level

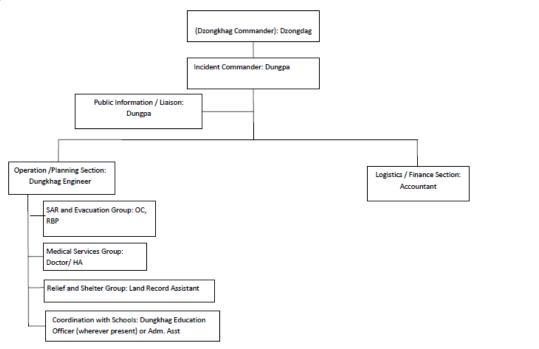


Fig. 20 ICS Block Level

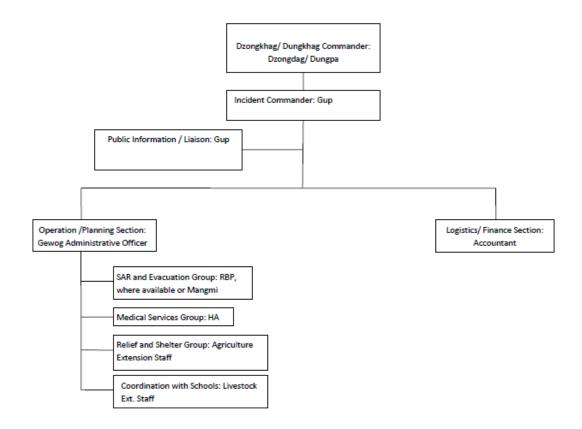


Fig 21. ICS Municipal Level

NEOC/ DDM Incident Commander: Thrompon Office of the Gyalpoi Zimpon Alternative IC: Executive Secretary and Army - Desuups Dzongkhag Commander: Dzongdag SP, RBP Liaison: Executive Secretary Public Information: Thrompon Operations Section Finance Unit: Accounts Logistics Section Planning Section Chief: Executive Secretary Officer Chief: Thromde Planning Chief: Administrative Officer Officer SAR and Evacuation Group Communication Unit: Chief: OC, RBP ICT Officer Situation & Documentation Unit: Disaster Focal Officer Medical Services Group: Medical Transportation Unit: Superintendent/ CMO (Hospital) Mechanical Technician Resource Tracking Shelter & Relief Group: Unit: HR Officer Supplies& Food Unit: Thromde Education Officer Procurement Officer Demobilization Unit:

Onsite Incident Response Management Team Structure at Thromde level (Thimphu, Phuentsholing, Gelephu and Samdrupjongkhar)

7. Implementation of Hyogo Framework for Action (HFA)

7.1 Strategic Outcome for Goal 1

Immediate Restoration Group:

Thromde Engineer

The Department of Disaster Management under the Ministry of Home and Cultural Affairs is established in 2008 as a National Coordinating Agency for Disaster Management in the country was an important step in Bhutan to establish an institutional structure to manage disaster risks, which indicated a government commitment to disaster management in the country.

Legal Officer

Coordination with Schools Unit: Thromde Education

In 2006 National Disaster Risk Management Framework is formulated as the first guiding principle for the policy and planning disaster activities in our country.

In February 2013, Disaster Management Act of Bhutan 2013 was enacted in the 10th Parliament Session. The act also envisages the decentralization of authority and resources to local level.

The National Influenza Pandemic Preparedness Plan (NIPPP) for the Country was formulated to support integrated planning and preparedness for pandemic influenza across all sectors.

The Climate Change Council has been established to address the impacts of climate change, which is also responsible for mitigation and adaptation measures against adverse impacts of climate change. The National Climate Change Policy and a National Adaption Program of Action (NAPA) has been developed.

Conducted several education awareness, trainings and workshops among the local community and school children to enhance knowledge and capacities on DRR, also conducted several mainstreaming advocacy and training programs to educate on the integration of DRR into development policies and plans.

The Guidelines for Preparation of the Eleventh Five Year Plan (2013-2018), has "Improved disaster resilience and management mainstreamed" as one of the 16 National Key Result Areas and as a cross-cutting theme. NKRAs are delivered by all sectors, agencies and local governments through their programmes. The Royal Government of Bhutan's Protocol for Policy Formulation also requires mainstreaming of cross-cutting issues, including DRR, as appropriate to the policy.

National Action Plans for Earthquake Safe School and Health Facilities to provide necessary and urgent direction to the two most vulnerable sectors.

7.2 Strategic Outcome for Goal 2

National Disaster Management Authority (NDMA) is constituted as per the DM Act 2013 and chaired by Prime Minister with all government Secretaries as members, ensuring coordination and mainstreaming of DM efforts.

In the 2nd NDMA meeting, member approved the list of members for the Inter-Ministerial Task Force (IMTF) comprising of experts from various relevant line ministries and agencies responsible for providing technical guidance to DDM, District DM Committees (DDMCs) and sectors.

DDMCs in 16 Dzongkhag is constituted as per the Executive Order from NDMA for formal establishment of DDMCs across the country.

Disaster Information and Management System (DMIS) has been developed for collection/dissemination of information for effective and efficient response.

Disaster Management Rules and Regulations formulated as per the DM Act 2013.

National Search and Rescue Team, local level SAR teams are being formed, trained and provided with basic equipment.

7.3 Strategic Outcome for Goal 3

Disaster Management Contingency and Planning Guidelines formulated and one Dzongkhag (Paro) has developed the Dzongkhag Disaster Management Plan as per the DM Act 2013.

Automated Early Warning system installed along the Punatsangchhu river basin with collaboration with Department of Hydro-Met Services and educated affected communities on risks, risk reduction strategies. Regular drills are conducted along Punatsangchhu river basin.

The water level of potential dangerous Glacial Lake known as Thorthormi Lake located above the head water of Punatsangchu River has been reduced by 5 meters reducing the risk of overflowing and lake outburst.

National Search and Rescue Team comprising 20 members is established and became member of the International Search and Rescue Group (INSARAG).

Bhutan Disaster Assessment (BDA) Tools and Standard Operating Procedures (SOPs) for post disaster needs assessment developed.

8. Sendai Framework for DRR (2015-2030)

The Department of Disaster management is working on the following Sendai Framework for DRR (2015-2030)

- 1. Understanding the Risk
- 2. Improving governance risk
- 3. Investing in DRR and
- 4. Strengthening, preparedness, response and recovery

Formulation of Disaster Management and contingency plans has been initiated for the Districts and Thromdes involving various stakeholders since 2016 and so far 8 Districts and 2 Thromdes DM and Contingency Plan has been finalised, remaining Districts and Thromdes plans are in draft stage and will be finalised soon. Disaster Risk management strategies and response mechanism during the times of any disaster were included in the DM and Contingency plan. Likewise, all the concerned agencies are directed to develop plans whereas Education Ministry has developed their own plans and conduct drill exercises yearly once in the school all over the country by the respective school.

In the Twelve Five Year Plan document, under the National Key Result Area-6 (NKRA) it's all about the Carbon Neutrality, Climate and Disaster Resilient with aims to ensure a carbon neutral development path and enhance capacity to respond, mitigate and adapt to climate change. It also aims to build resilience and preparedness to respond to disasters thereby reducing losses on human lives, infrastructure and livelihood. National Environment Commission Secretariat (NECS) and Ministry of Home and Cultural Affairs are the lead agencies for this NKRA. The following strategies and programs covers the DRR activities involving different stakeholders.

Strategies

In order to address the challenges and achieve the NKRA, following strategies have been identified:

- Mainstreaming environment in all sectoral and local government plans.
- Managing waste as a national flagship programme.
- Exploring eco-friendly public transport system.
- Enhancing mitigation and adaptation to climate change.
- Strengthening preparedness and response to both natural and man-made disasters.

Programmes

The following programmes will be implemented to achieve the NKRA:

- 1. Climate smart and disaster resilient development
 - This programme aims to formulate and implement climate change responsive policies in agriculture and farming. The programme will promote green climate technologies, management of pests, diseases and disaster in the agriculture sector. The programme will be implemented by MoAF.
- 2. Strengthening waste prevention and management
 - This programme aims to ensure strict enforcement of the Waste Prevention and Management Act, 2009 and its regulations. The National Integrated Solid Waste Management Strategy, 2014 will be implemented to attain zero waste. The programme will be implemented by the NECS.
- 3. Strengthening water security and enhancing management
 This programme aims to enhance monitoring of environmental fl ow of major rivers. The
 programme will be implemented by the NECS.
- 4. Implementation of bilateral and multilateral environment programmes
 This programme aims to ensure that Bhutan fulfi Is its bilateral and multilateral environmental
 agreements. It will also facilitate eff ective implementation of low emission and climate resilient
 development activities. The programme will be implemented by NECS.

- 5. Enhancement of disaster risk reduction and management
 - This programme aims to enhance Disaster Risk Reduction and Management through systematic and holistic approach of managing disaster. It will strengthen disaster preparedness, response and recovery capacity and also institute eff ective post disaster mechanisms to ensure disaster risk information and resilient development at all levels of the government and community at large. The programme will be implemented by MoHCA (DDM)
- 6. Weather and climate services for building climate resilience
 This programme focuses on development of reliable weather and seasonal climate forecasts,
 develop agro-met, aviation and weather warning services. The programme will be
 implemented by the National Centre for Hydrology and Metrology (NCHM).
- 7. Hydrology, cryosphere and water resources information and early warning services This programme aims to strengthen institutional capacity including infrastructure for regular monitoring, risk assessment and early warning system of natural disaster. The programme will be implemented by NCHM.
- 8. Promote use of alternative renewable energy
 This programme aims to develop renewable energy resources to supplement the national
 energy needs by harnessing solar and wind energy. The programme will be implemented by
 MoEA.
- 9. Safe, reliable eco-friendly and sustainable surface transport
 This programme aims to ensure low emission transport system and promote green transport.
 This programme will be implemented by MoIC.
- 10. LG programme on carbon neutral, climate and disaster resilient development This programme aims to undertake strengthening mitigation and adaptation measures through installation of bio-gas plants, promotion of quality and resilient infrastructures, and sustainable land management and agriculture practices. The programme will be implemented by LGs.

9 Recent Major Projects on Disaster Risk Reduction

Table 11: List of recent major project on DRR in Bhutan

SI#	Name of the Project	Duration	Amount (Million)	Funding	Implementing agencies	Status
1	PHRD Grant for Improving Resilience to Seismic Risk	2013- 2017	US\$ 1.2855	Government of Japan under World Bank as administrator	DDM, DoC, DES & DGM	On-going
2	Addressing the Risks of Climate-induced Disaster through Enhanced National and Local Capacity for Effective Actions	2014- 2017	US\$ 54.54	UNDP	DDM, GNHC, MoEA, MoWHS, MoHCA, MoAF, Phuentsholin g Thromde, Mongar Municipality & Tarayana Foundation	On-going

3	DipECHO-VII project on "School Based Disaster Preparedness"	2013- 2015		DIPECHO through Save the Children	DDM, DSE	Complete d
4	Institutional Strengthening and Setting up of GLOF Early Warning and Rainstorm Flood Forecasting in Mangdechhu and Chhamkharchhu Basins	2014- 2015	US\$ 0.07	Mangdechhu Hydroelectric Project Authority (MHPA)	DDM	Complete d
5	Response and Recovery Preparedness in Bhutan	2014- 2016	US\$0.26	UNDP & UNOOSA	DDM	Complete d
6	Improving Disaster Management Capacity in the Kingdom of Bhutan;	2012- 2014	US\$ 0.40	World Bank	DDM	Complete d
7	Bhutan Recovery and Reconstruction project	2009- 2011		UNDP-BCPR with support from CIDA	DDM	Complete d
8	National Action Plan for School and Hospital Earthquake Safety			GFDRR	DDM, MoH, MoE	completed
9	Climatic Risk management through Enhanced national, local and community- level resistance	Jan 2014- Dec.2014	US\$ 0.3	UNDP	DDM, DES	Complete d
10	Glacial Lake Outburst Floods (GLOF) Project	2012		ADRC	DDM, MoE	Complete d
11	National Recovery and Reconstruction Plan 2009	2009- 2013	Please refe	completed		
12	National Recovery and Reconstruction Plan 2011	2011- 2016	Please refe	Complete d		
13	Early Warning System	2019	5.00 (JICA	ongoing		
14	Flood Mitigation	2019- 2020	5.00(world	Initiated		

10 Challenges and way forward

Bhutan being least developed country and with the climatic changes around the globe has high risks of natural disasters like Earthquakes, Floods, landslides fire etc. which hindrance to the normal development of the country. The other challenges are low institutional and technical capacity, finalization of DM and contingency plans for Districts and community plan, inadequate budget for financing recovery and reconstruction, insufficient mainstreaming of DRR and climate change as well as lack of multi-sectoral coordination.

The way forward is to build the capacity of the Disaster Management Officers of the Districts, develop and re-visit the DM and Contingency plan for implementation, build capacities for SAR team and procure the relevant equipment, setting up of emergency operation centers in all the Districts and Thromdes as well as emergency communication systems, develop multi-hazard atlas and implementation of ICS system during the response of any kind of disasters.

11 Asian Disaster Reduction Center Counterpart

Bhutan joined as the member of ADRC in 2007 and the Department of Disaster Management under Ministry of Home and Cultural Affairs, Royal Government of Bhutan is designated as the counterpart.

Contact Information:

Department of Disaster Management Ministry of Home and Cultural Affairs Post Box No. 1493

Phone: +975-2-321004, +975-2-334944

Fax: +975-2-325035. Thimphu: Bhutan

10. References

ADRC. (2015). Information on disaster risk reduction of the member countries. Retrieved from http://www.adrc.asia/disaster/index.php

NSB. (2014). National statistics bureau. Retrieved from www.nsb.gov.bt.

Lotay, Y. (2013). Windstorm damage assessment and prevention on traditional Bhutanese roofs.

DDM. (2010). National recovery and reconstruction plan.

DDM. (2012). National recovery and reconstruction plan

DDM. (2014). National progress report on the implementation of the hyogo framework for action (2013-2015). Retrieved from

http://www.preventionweb.net/files/40139 BTN NationalHFAprogress 2013-15.pdf

DDM. (2013). Disaster management act of Bhutan.

RGoB. (2009). Joint rapid assessment for recovery, reconstruction and risk reduction. Retrieved from http://www.ddm.gov.bt/download/Joint%20Rapid%20Assessment.pdf

ARDC. (2014). Country Report of Yeshy Lotay VR 2014.

DoFPS (2017). Forest Facts and Figures retrieved from http://www.dofps.gov.bt/wp-content/uploads/2017/07/ForestBookletFinal.pdf

Documents Links

- 1. http://www.kuenselonline.com/rain-flooding-cause-more-damage-down-south/
- 2. http://www.kuenselonline.com/gelephu-flooded/
- 3. http://www.kuenselonline.com/monsoon-causes-damage-across-country/http://www.kuenselonline.com/heavy-rains-wreak-havoc-in-south/
- 4. http://www.bbs.bt/news/?p=60683
- 5. http://www.bbs.bt/news/?p=60701
- 6. http://www.bbs.bt/news/?p=60668
- 7. http://www.bbs.bt/news/?p=60675
- 8. http://www.bbs.bt/news/?p=60663
- 9. http://www.kuenselonline.com/landslide-destroys-house-causes-roadblocks-and-power-failure-ingasa/
- 10. http://www.bbs.bt/news/?p=60628
- 11. http://www.bbs.bt/news/?p=60609
- 12. http://reliefweb.int/report/bhutan/bhutan-flash-floods-situation-report-no-4-29-july-2016
- 13. http://www.kuenselonline.com/windstorm-damages-792-homes/ Windstorm damage April 2015
- 14. http://www.dofps.gov.bt/wp-content/uploads/2017/07/ForestBookletFinal.pdf Forest fact and Figures-Bhutan 2016
- 15. Disaster Management Act of Bhutan 2013
- 16. National Disaster Risk Management Framework 2006
- 17. National Recovery and Reconstruction Plan for 2009 Earthquake
- 18. Guideline on Proper Construction Practices for Non-Engineered Buildings
- 19. National Action Plan for School Earthquake Safety
- 20. National Action Plan for Earthquake Safety of Health Facilities
- 21. <u>Environmental Management Framework for Bhutan for the Improving Resilience to Seismic</u>
 Risk Project
- 22. Twelve Five Year Plan (2018-2023)